### **SOUTHERN AREA COORDINATION CENTER**



# 2017 ANNUAL ACTIVITY REPORT PREDICTIVE SERVICES



GA-OKR West Mims Fire 2017

















## Southern Area 2017 Activity Report

#### **Table of Contents**

. 3
.4
. 6
. 7
.7
7
8
9
10
1
.12
15
16
17
18
19
20
23
32
33
34
36
37
38

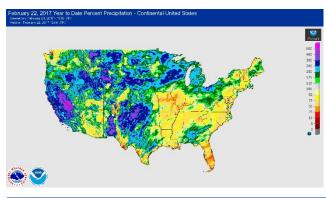
#### 2017 Southern Area Fire Weather

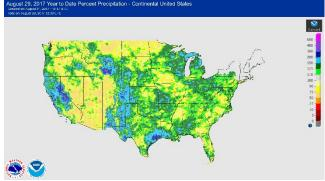
The year of 2017 began with a weak El Niño signature in the tropical Pacific. This warm anomaly began to fade in August and the tropical waters of the Pacific remained in a cold bias for the remainder of the year. This signature, along with a number of other oscillations on a hemispheric and/or global scale, has a significant influence upon weather conditions in the Southeastern United States.

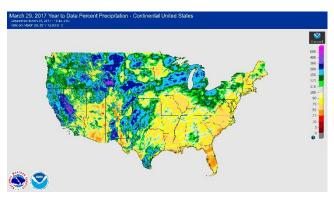
January featured above normal rainfall for most of the Southern Area with the exception of Florida, Deep South Texas, and the Mid-Mississippi River Valley. Oddly enough, by the end of January 2017, the wettest areas were western Texas and western Oklahoma.

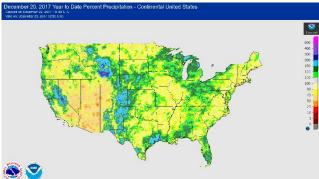
However, during February the dryness began to build over the Carolinas and Virginia as well as January 29, 2017 Year to Date Percent Precipitation - Continental United States (needed in January 24, 507) 1206 LTC

the Lower Mississippi River Valley. Dryness expanded during March to include most of the Southern Area except western Texas and Oklahoma. This trend continued into June and July where many areas recovered somewhat. Texas in particular began to show some drying in July which was moderated by Hurricane Harvey somewhat in August. This mixture of above normal and below normal precipitation continued to be the case for the balance of the year with much of the Southern Area registering year-to-date deficits by the end of December. Western Texas, the Gulf Coast from Corpus Christi, Texas to Mobile, Alabama, and central and southern Florida were the notable exceptions, ending the year with surpluses of rainfall.

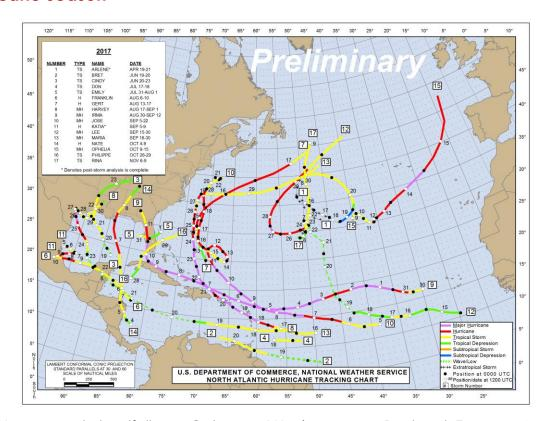








#### 2017 Hurricane Season



Hurricane Harvey made landfall as a Category 4 Hurricane near Rockport, Texas on August 25. Harvey was the first major hurricane to make landfall on the United States since 2005. Rainfall totals exceeded 60 inches which resulted in extensive flooding in the Houston metro area. Harvey's unusual track inland, followed by a re-emergence into the Gulf of Mexico, followed by a second landfall in southwest Louisiana on August 30 was unique in many aspects. This unique track was at least partially responsible for the flooding that occurred. Harvey's winds at landfall were 132 mph near Corpus Christi, Texas, but only 46 mph on the coast of southwest Louisiana. Harvey finally dissipated near Frankfurt, Kentucky on September 2, but lost tropical storm status while still in Louisiana.

Hurricane Irma moved very close to the US Virgin Islands (USVI) on September 6 as a Category 5 Hurricane with winds to 184 mph with gusts to 205-210 mph. Irma was one of the most powerful Atlantic storms on record and formed just west of the Cape Verde Islands. Irma caused extensive damage on St. John, USVI and some damage on St. Thomas, USVI as well. Irma wind field clipped the northeast corner of Puerto Rico and did some damage on that island as well, even though its track took it over the open waters to the northeast of Puerto Rico. Hurricane Irma, also a Category 4 Hurricane, made landfall on Cudjoe Key, Florida on September 10 with winds to 132 mph. Irma's strong winds and storm surge are held accountable for destroying 65% of the buildings in the Florida Keys. Irma's track took it northwest across the Florida Peninsula, across southwest Georgia, and finally dissipated near the junction of Alabama, Tennessee, and Mississippi on September 12. Irma remained a hurricane as far north as Brooksville, Florida and it remained a tropical storm as far north as Columbus, Georgia. Irma's peak winds were listed as 184 mph and with a central pressure was as low as 914 millibars.

The third hurricane of note was Maria, which formed in the tropical Atlantic to the southeast of the Windward Islands. Maria intensified rapidly from 52 mph on September 16 to 175 mph on September 19. Maria tore across the island of Dominica on September 18 with winds of 161 mph, devastating 95% of the structures on the island. Maria continued as a Category 5 Hurricane as it moved toward the U.S. Virgin Islands and Puerto Rico. Rain bands first approached St. Croix, USVI, as well as portions of St. Thomas, USVI and St. John, USVI during the morning hours on Tuesday, September 19th. Maria made it up to 175 mph that Tuesday evening, and it's eye wall missed St. Croix, USVI by about five miles. Maria's eye wall did travel over Viegues, Puerto Rico early that morning. Maria made landfall in Puerto Rico with winds of 155 mph on September 20. Category 5 strength begins at 156 mph. Maria's northwest track across the island of Puerto Rico caused widespread devastation to transportation, agriculture, communication, and energy infrastructure and was the strongest hurricane to impact Puerto Rico since 1928. Maria's track kept it north of Hispaniola, just east of the Bahamas, and east of the CONUS. Maria finally turned eastward off the coast of North Carolina on September 27 and remained a powerful extra-tropical storm in the mid-Atlantic through October 2. Maria's peak winds were listed as 173 mph and with a central pressure was as low as 909 millibars. Maria is the 10th most intense hurricane categorized by pressure in the Atlantic basin.

Hurricane Nate made landfall on the southeast "toe" of Louisiana on October 7 with winds to 86 mph and then a subsequent landfall on the coast of southern Mississippi on October 8. Nate formed in the warm waters off the coast of Nicaragua on October 4 and finally dissipated in western Pennsylvania on October 9.

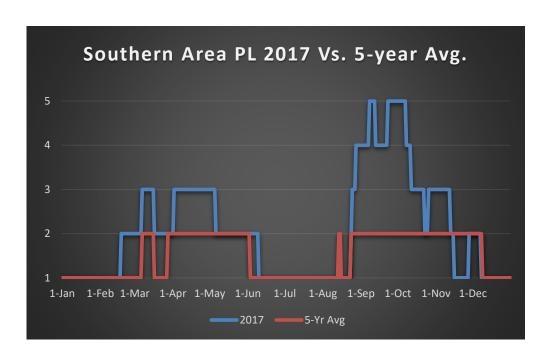
#### **Preparedness Level Review**

The first Preparedness Level (PL) change occurred towards late February into PL 2, about a month ahead of the 5 year average. With fire activity continuing to increase in multiple areas throughout the Southern Area, the PL increased in March and throughout April up to PL 3.

Fire Activity in the Southern Area minimized towards the summer months of May through August, but due to the emergency responses during the Hurricane Season and



western mobilization, PL increased to 5. The PL remained at PL 5 for 20 inconsecutively days before quickly dropping back to PL 1 before year end.



#### **Season Review**

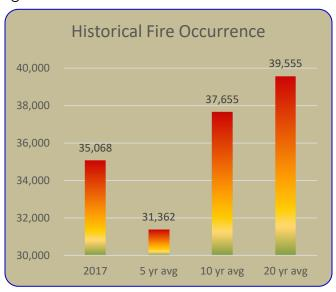
#### Fire Summary for the Southern Area

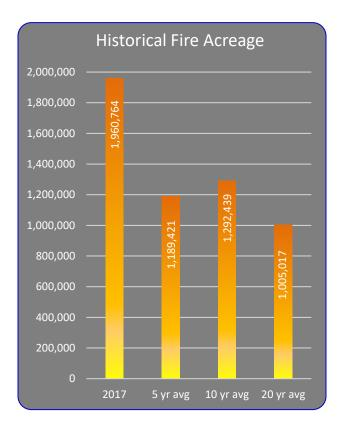
Fires reported in the Southern Area were above the 5-year average for fire occurrence and total acres burned during 2017. As of December 31, there were 35,068 fires reported, burning a combined total acres of 1,960,764. This data came from the Fire and Aviation Management Web Applications Program (FAMWEB).

	BIA	DOD	FWS	NPS	USFS	ST/Other	Total
Fires	626	477	112	62	533	33,258	35,068
Acreage	33,413	39,739	181,487	55,687	38,211	1,612,227	1,960,764

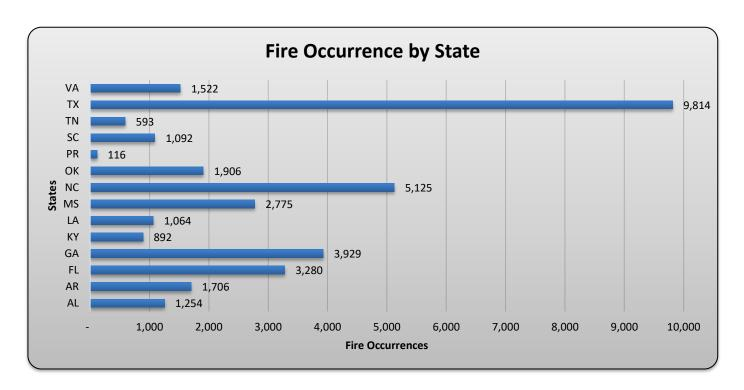
#### Historical Southern Area

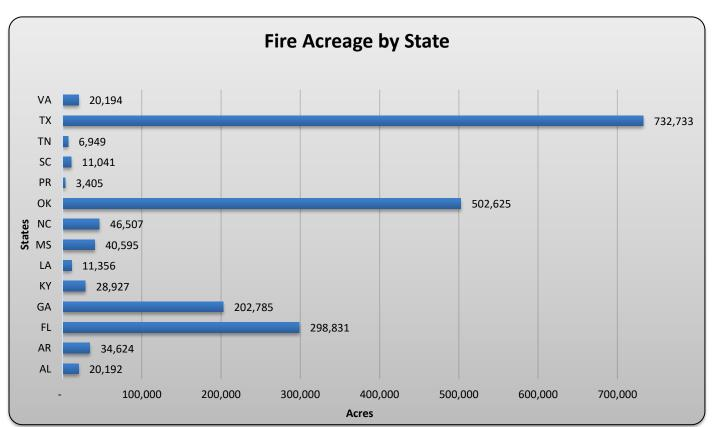
The 2017 fire season was 93 percent of the Southern Area 10-year annual average for wildfires reported. There were 35,068 wildfires reported in the Southern Area (compared to 33,504 wildfires reported in 2016). The number of acres burned was well above normal in 2017 with 1,960,764. Large fires that burned across the Southern Great Plains in Oklahoma, Texas, and South Georgia were major contributors to 2017 fire acreages.





#### **Summary of Fire Activity by State**





#### Year End Totals by Cause

Fire statistics for this report were pulled from FAMWEB. There was a slight increase in human caused fires during 2017 at 33,828 fires reported compared to 2016 at 33,011 fires.

Fire Cause by Agency

	Hun	nan	Light	ning	Total		
	Fires	Acres	Fires	Acres	Fires	Acres	
BIA	611	33,025	15	388	626	33,413	
ST/Other	32,106	1,486,651	1,152 125,576		33,258	1,612,227	
DOD	467	37,536	10	2,203	477	39,739	
USFS	496	31,575	37	6,636	533	38,211	
FWS	102	20,833	10	160,654	112	181,487	
NPS	46	53,928	16 1,759		62	55,687	
Total	33,828	1,663,548	1,240	297,216	35,068	1,960,764	

BIA

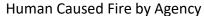
DOD

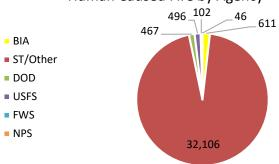
USFS

■ FWS

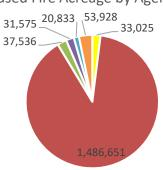
NPS

■ ST/Other

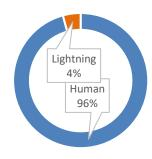




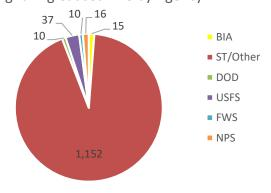
#### Human Caused Fire Acreage by Agency



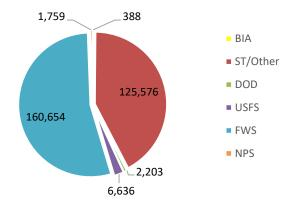
Fire Causes in the Region



Lightning Caused Fire by Agency



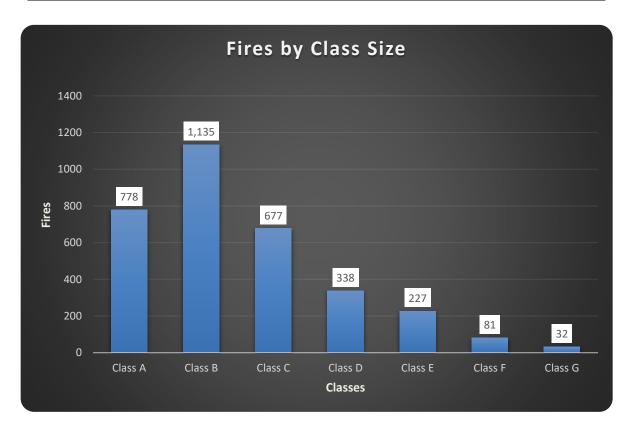
Lightning Caused Fire Acreage by Agency



#### Fires By Class Size

Fire statistics for this table and graph were pulled from Wildland Fire Decision Support System (WFDSS). It should be noted that not all agencies enter their wildfires into WFDSS and this data has not been reconciled with the fire reporting system of record.

	Fires By Class Size											
Agency	Α	В	С	D	E	F	G	Total				
BIA	384	148	63	22	18	11	3	649				
DOD	0	0	0	2	1	2	0	5				
FWS	90	60	23	9	10	6	4	202				
NPS	142	17	8	2	2	2	3	176				
USFS	136	282	282	39	15	5	1	760				
ST	26	628	301	264	181	55	21	1476				
Total	778	1135	677	338	227	81	32	3268				

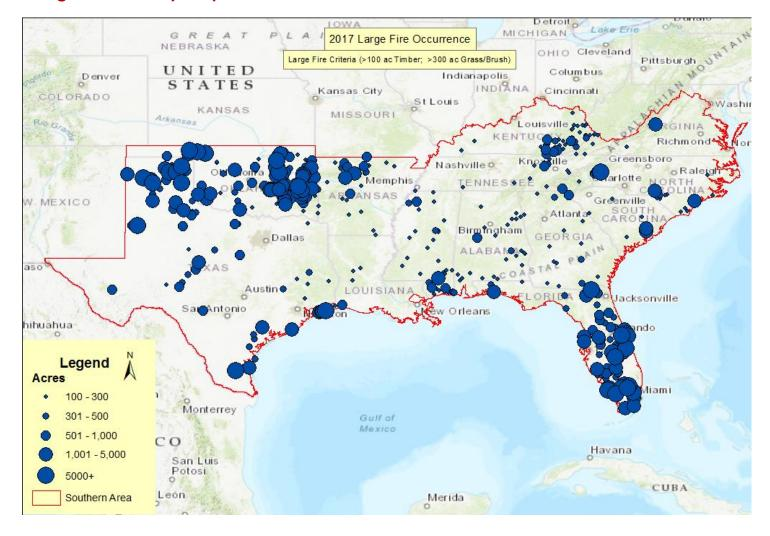


Fire Class Sizes:

A: Less than or equal to 0.25 acres

B: 0.26 to <10 acres C: 10 to <100 acres D: 100 to <300 acres E: 300 to < 1,000 acres F: 1,000 to <5,000 acres G: 5,000+ acres

#### **Large Fire Activity Map**



#### **Large Fire Activity Review**

Per the National Mobilization Guide, a large fire is a wildland fire managed for complete perimeter control (Full Suppression) that is 100 acres or larger in timber fuel types and 300 acres or larger in grass or brush fuel types. There are other incidents that require ICS-209s, but the chart below includes only fires that were 1,000+ acres, and are sorted by start date of the incident due to the significant amount of 209 submissions for the year. There were 106 fires that exceeded 1,000 acres in 2017; 133 less than 2016.

Incident Number	Name	Start Date	Cause	Fire Size
OK-OKS-170001	Squirrel Creek	January 5, 2017	Human	2,000
OK-OKS-170002	Perfect Storm	January 10, 2017	Human	1,400
TX-TXS-005001	Hopper	January 22, 2017	Unknown	8,000
OK-ECU-170041	Beaver Mountain	January 31, 2017	Human	5,240
AR-ARS-0036D8	Bear Creek	January 31, 2017	Unknown	1,052
OK-ECU-170040	Powder Mill	February 1, 2017	Human	1,272
OK-SEU-170051	Mcgee Creek Fire	February 3, 2017	Human	2,589
SC-FMF-000023	Bullhead	February 4, 2017	Human	1,115
MS-MNF-020014	Ditch Cricket	February 10, 2017	Human	3,180
TX-TXS-001002	Tripp	February 10, 2017	Human	2,465
OK-NEU-170102	Spike Road	February 13, 2017	Human	2,500
NC-NCS-170009	T Island	February 14, 2017	Human	1,513
FL-FLS-120129	Three Forks #8	February 15, 2017	Human	7,200
FL-FLS-140093	Cr630 E	February 15, 2017	Unknown	5,550
OK-SEU-170107	Chockie Fire	February 17, 2017	Human	1,500
TX-TXS-001005	Lit Ranch	February 23, 2017	Human	12,913
TX-TXS-001008	303	February 28, 2017	Human	9,299
TX-TXS-001009	Prison	February 28, 2017	Unknown	2,444
OK-OKS-170016	Salt Fork	March 1, 2017	Human	1,211
OK-OMA-017035	Spocogee	March 1, 2017	Human	6,478
OK-OSA-017026	Milsap	March 2, 2017	Human	9,636
OK-OMA-017037	Lost Creek	March 2, 2017	Human	2,135
OK-OMA-017040	Dairy Farm	March 2, 2017	Human	3,265
OK-OKS-170022	Latimar	March 3, 2017	Human	2,412
OK-WEA-017036	Tucker	March 3, 2017	Human	1,030
OK-NEU-170156	Hilltop	March 4, 2017	Human	1,400
OK-SEU-170167	Atoka WMA	March 4, 2017	Human	2,147
OK-ECU-170156	Donaho	March 4, 2017	Human	1,223
OK-NEU-170161	Bunch Mt	March 5, 2017	Human	1,100
FL-FLS-170088	Lee Williams Rd	March 5, 2017	Human	7,230
FL-FLS-180096	Trail Fire	March 5, 2017	Human	1,065
TX-TXS-001011	Dumas Complex	March 6, 2017	Human	28,800

Incident Number	Name	Start Date	Cause	Fire Size
FL-FLS-180098	Bottle	March 6, 2017	Human	2,000
OK-OMA-017041	Irate	March 6, 2017	Human	3,000
TX-TXS-001012	Perryton	March 6, 2017	Human	318,156
TX-TXS-001013	Lefors East	March 7, 2017	Human	135,000
OK-OKS-000529	NW Oklahoma Complex	March 7, 2017	Unknown	779,292
OK-OSA-017032	Howell	March 10, 2017	Human	1,900
FL-FLS-120196	North Cane	March 15, 2017	Human	7,300
OK-OMA-017047	Quassarte	March 16, 2017	Human	2,218
OK-ECU-170191	South Spring Mountain	March 16, 2017	Human	1,200
NC-NCF-170089	White Creek	March 16, 2017	Lightning/Natural	5,538
FL-FNF-001240	Red Fox	March 18, 2017	Human	3,008
FL-BCP-017026	Parliament	March 18, 2017	Human	26,471
OK-OMA-017049	Chupco	March 19, 2017	Human	3,756
OK-OMA-017057	Weogufkee	March 19, 2017	Human	1,888
OK-NEU-170207	Persimmon Ridge	March 20, 2017	Human	3,700
OK-OMA-017054	Coker	March 20, 2017	Human	2,368
OK-OKS-000636	Chewy - Proctor Hill	March 20, 2017	Unknown	1,850
OK-OKS-000633	Sportsman Club	March 20, 2017	Unknown	1,020
OK-NEU-170211	Middle Ridge	March 21, 2017	Human	1,200
OK-ECU-170209	Little Fourche	March 21, 2017	Human	1,340
OK-ECU-170213	Lost Fire	March 21, 2017	Human	1,267
OK-OKS-000655	Gun Range	March 21, 2017	Unknown	1,509
OK-OKS-170032	Sherwood Forest	March 22, 2017	Human	2,100
OK-WEA-017047	Walker	March 22, 2017	Human	1,641
OK-NEU-170233	Swinging Bridge	March 23, 2017	Human	3,700
TX-TXS-001018	Rankin Ranch Road	March 23, 2017	Human	60,000
OK-OKS-170814	Stuart Hill	March 23, 2017	Human	1,355
OK-ECU-170220	Potato Hills	March 23, 2017	Human	1,100
OK-OKS-000667	Jackson Ranch	March 23, 2017	Unknown	8,500
OK-OKS-000690	Hargrove	March 24, 2017	Unknown	3,475
FL-BCP-017033	Cowbell	March 30, 2017	Unknown	21,963
FL-FLS-180138	Holiest Land	April 1, 2017	Human	3,285
SC-FMF-000144	Turn Table Fire	April 2, 2017	Human	1,360
TX-TXS-005008	Baffin 2	April 3, 2017	Lightning/Natural	1,500
FL-FLS-180144	Holiday	April 5, 2017	Unknown	6,800
GA-OKR-017006	West Mims	April 6, 2017	Lightning/Natural	152,515
FL-FLS-110237	Water Tower	April 8, 2017	Lightning/Natural	1,110
NC-NCS-170029	Dobson Knob	April 9, 2017	Human	1,760

Incident Number	Name	Start Date	Cause	Fire Size
VA-VAS-2017WR0411	Goshen Pass	April 10, 2017	Human	3,100
FL-FLS-110268	Lead Place	April 16, 2017	Human	1,775
NC-NCS-170034	Gardner Farm Lane	April 17, 2017	Other	1,355
TX-TXS-001022	Kritser East	April 19, 2017	Human	1,546
FL-FLS-170178	30th Ave	April 20, 2017	Unknown	7,068
FL-MIR-2017018	Blackpoint	April 21, 2017	Human	4,738
FL-FLS-120319	Triple Ranch	May 1, 2017	Lightning/Natural	1,354
FL-MIR-2017020	International	May 4, 2017	Lightning/Natural	1,600
FL-FLS-110326	Anclote Branch	May 6, 2017	Unknown	2,275
FL-FLS-150305	Raintree Blvd.	May 13, 2017	Unknown	3,128
FL-FLS-0160456	Crane Island	May 13, 2017	Unknown	4,408
FL-FLS-180196	Mother's Day	May 14, 2017	Unknown	3,150
FL-MIR-2017023	Echo Springs	May 17, 2017	Human	8,800
FL-FLS-180203	Three Mile	May 19, 2017	Unknown	19,528
FL-FLS-180204	Campfire	May 20, 2017	Human	21,000
FL-FLS-120380	Water Plant	May 26, 2017	Lightning/Natural	1,660
FL-FLS-180211	Dragonfly	May 27, 2017	Unknown	29,937
FL-APQ-017045	Crater Hill	May 30, 2017	Lightning/Natural	2,200
TX-TXS-001025	Romero	June 21, 2017	Lightning/Natural	1,758
FL-FLS-120461	Tucker	June 26, 2017	Lightning/Natural	4,500
TX-AHR-000001	WF Middleton	July 7, 2017	Lightning/Natural	1,202
FL-MIR-2017028	Rivers Edge	July 8, 2017	Lightning/Natural	6,100
TX-MCR-000004	Unit 12 Afternoon Fire	July 9, 2017	Lightning/Natural	1,623
OK-OKS-170033	Harmon Co. River Fire 2017	July 20, 2017	Other	3,000
TX-TXS-001026	Bowers Ranch	July 22, 2017	Lightning/Natural	8,253
OK-OKS-170034	Flat Top	July 23, 2017	Lightning/Natural	2,975
TX-TXS-001520	Aeromotor	July 23, 2017	Lightning/Natural	4,866
TX-TXS-001027	County Road 20	July 24, 2017	Lightning/Natural	1,300
FL-EVP-017073	Keyhole Hammock	August 15, 2017	Lightning/Natural	1,702
TX-TXS-004037	Salem Rd	August 18, 2017	Unknown	1,143
TX-MCR-000006	Whites Easement	August 19, 2017	Lightning/Natural	1,250
TX-TXS-001529	Kirby Ranch	September 19, 2017	Lightning/Natural	1,115
TX-SNR-2018-01	2018 North Sargent WF	October 16, 2017	Human	3,891
TX-MCR-000012	WF Perkins Blowout	October 17, 2017	Unknown	7,966
FL-EAQ-065846	Hidden	November 21, 2017	Human	1,050
AR-OZF-001149	Toms Mill	November 25, 2017	Human	2,014

#### **Prescribed Fire Review**

The following statistics display prescribed fires and acres burned by units as reported on the Daily Situation Report within the FAMWEB Program. Only agencies who reported prescribe fires and acres to the FAMWEB Situation Report Program are represented in the chart below.

#### **Prescribed Acres Completed by Agency**

	USDA DOI					DOD	ST &		
Agency	USFS	BIA	FWS	NPS	BLM	DOD	ST	PRI	Total
Rx fires	724	85	137	41	204	753	95,440	100,348	197,732
Acres	591,894	10,352	81,801	159,415	3,253	182,094	2,585,637	1,959,974	5,574,420

#### Prescribed Acres Completed by State/Area

	AL	AR	FL	GA	KY	LA	MS
Rx Fires	13,157	1,162	86,115	83,588	23	181	2,498
Acres	994,455	214,859	2,182,980	1,255,221	3,746	22,534	211,166

	NC	OK	PR	SC	TN	TX	VA
Rx Fires	1,427	52	2	8,895	36	205	424
Acres	180,558	6,953	20	342,066	6,780	190,451	14,238

#### **Resource Order Summary**



During 2017, the dispatch community in the Southern Area entered 36,618 requests, and were able to fill 26,406 or approximately 72% of requests. There was a 7% decrease in orders filled from 2016. Only 265 orders were deleted. About 9% of the total orders were filled for FEMA hurricane response.



GA-OKR West Mims Fire 2017

	All Resource Orders by Southern Area											
Req Catalog Name	Enter	Delete	Place	Retrieve	Fill	Unfill	Reassign	Release	Cancel	Cancel UTF	UTF	
Aircraft	700	6	961	49	606	18	174	500	62	36	80	
Crew	174	1	283	18	227	36	38	120	27	5	17	
Equipment	3,379	17	2,280	214	2,942	89	251	2,751	403	80	391	
Overhead	16,929	70	15,263	801	15,987	641	3,737	12,947	1,045	212	4,935	
Supply	15,436	171	3,657	239	6,644	2	48	741	5,839	93	8	
Summary	36,618	265	22,444	1,321	26,406	786	4,248	17,059	7,376	426	5,431	

	FEMA Hurricane Response											
Req Catalog Name	Enter	Delete	Place	Retrieve	Fill	Unfill	Reassign	Release	Cancel	Cancel UTF	UTF	
Aircraft	1	0	0	0	0	0	0	0	1	0	0	
Crew	10	0	22	1	13	5	1	9	2	0	0	
Equipment	277	5	106	0	250	7	10	241	28	2	0	
Overhead	1,419	6	1,238	72	1,358	62	235	1,187	70	59	277	
Supply	1,031	7	313	10	829	1	7	51	203	9	9	
Summary	2,738	18	1,679	83	2,450	75	253	1,488	304	70	286	

				Non FEMA	Hurrico	ine Res	sponse				
Req Catalog Name	Enter	Delete	Place	Retrieve	Fill	Unfill	Reassign	Release	Cancel	Cancel UTF	UTF
Crew	22	0	3	0	30	11	0	20	6	1	3
Equipment	332	0	49	0	309	14	7	286	39	1	1
Overhead	1,332	4	1,126	43	1,346	80	78	1,189	69	9	162
Supply	1,333	5	462	15	1,170	6	0	77	151	14	39
Summary	3,019	9	1,640	58	2,855	111	85	1,572	265	25	205

	equest Catalog Name: Aircraft  Req Category   Req Catalog Item Name   Enter   Delete   Place   Retrieve   Fill   Unfill   Reassign   Release   Cancel   UTF   Name   UTF   UTF   Name   UTF   UTF   UTF   Name   UTF   UTF   UTF   Name   UTF   UTF   UTF   UTF   UTF   UTF   UTF   Name   UTF   UT												
Name		Enter	Delete	Place	Retrieve	Fill	Unfill	Reassign	Release	Cancel		UTF	
*Service - Category Not Listed	!Aircraft Service - Not in Catalog (SEE DOC)	1	0	1	0	1	0	0	1	0	0	0	
*Service - C	ategory Not Listed	1	0	1	0	1	0	0	1	0	0	0	
	Airtanker, Type 4 (Single Engine)	2	0	3	0	1	0	0	2	0	1	2	
	Airtanker, Type 3 Single, Multi or Type 4	2	0	8	1	7	0	1	1	0	0	0	
	Airtanker, Any Type	7	1	4	0	6	0	3	4	0	0	0	
	Airtanker, Type 1 or 2	24	0	39	0	25	0	5	16	0	4	8	
Airtanker	Airtanker, Type 3 (Single Engine)	3	0	13	0	17	3	0	3	0	0	0	
	Airtanker, Type 3 (Multi- Engine)	4	0	4	0	2	0	2	2	0	0	0	
	Airtanker, VLAT		0	13	0	3	0	3	0	1	1	2	
Airtanker, Type 3 or 4		15	0	28	1	28	1	2	15	0	0	0	
	60	0	56	3	49	0	15	40	4	2	0		
A	Airtanker			168	5	138	4	31	83	5	8	12	
	Fixed Wing, Aerial Supervision Module	79	2	68	3	75	1	19	61	4	1	1	
	Fixed Wing, Air Tactical	44	0	77	8	42	2	13	30	4	0	22	
Fixed Wing	Fixed Wing, Leadplane	6	0	6	0	9	0	0	6	0	1	0	
	Fixed Wing, Infrared	4	0	9	0	1	0	0	7	0	0	0	
	Fixed Wing, Reconnaissance	6	0	12	0	5	0	0	5	0	1	5	
	Fixed Wing, Passenger	3	0	2	0	0	0	0	0	1	2	0	
Fix	xed Wing	142	2	174	11	132	3	32	109	9	5	28	
	Air to Ground AM - Flight Following	1	0	1	0	0	0	0	0	1	0	0	
Frequency	Air to Air AM	25	0	48	1	6	0	2	25	0	0	0	
	Air to Ground FM	10	0	20	0	1	0	1	9	0	0	0	
Fı	requency	36	0	69	1	7	0	3	34	1	0	0	
	Helicopter, Type 1 Limited	61	0	84	5	44	1	22	46	3	4	6	
	Helicopter, Type 1 Standard	1	0	0	0	0	0	0	0	1	0	0	
Helicopter	Helicopter, Type 2 Limited	3	0	3	0	2	0	0	3	0	0	0	
	Helicopter, Type 3 Standard	193	1	216	14	184	10	76	113	26	8	13	
	Helicopter, Type 3 Limited	2	0	0	0	1	0	0	1	1	0	0	
	Helicopter, Type 2 Standard	19	0	21	0	14	0	10	9	1	0	0	
Н	elicopter	279	1	324	19	245	11	108	172	32	12	19	
á · · · ·	Service - Infrared Flight	94	1	195	8	63	0	0	81	11	10	20	
Service - Aviation	Service - Temporary Flight Restriction	26	1	30	5	20	0	0	20	4	1	1	
Servi	Service - Aviation		2	225	13	83	0	0	101	15	11	21	
	Aircraft Summary	700	6	961	49	606	18	174	500	62	36	80	

#### **Crew Resource Order Summary**

Request Catal	og Name: Crew											
Req Category Name	Req Catalog Item Name	Enter	Delete	Place	Retrieve	Fill	Unfill	Reassign	Release	Cancel	Cancel UTF	UTF
	Crew, Type 1 or 2 IA	3	0	14	1	6	0	0	4	0	0	0
	Crew, Type 2	2	0	3	1	3	1	0	0	2	0	0
	Crew, Type 1	65	0	89	10	50	6	24	31	9	5	8
Fire	Crew, Type 2 Any	3	0	6	0	3	0	1	2	0	0	0
	Crew, Type 2 IA	45	1	116	6	89	12	12	30	8	0	5
	Crew, Type Any	1	0	0	0	0	0	0	0	1	0	0
	Crew, Misc	39	0	0	0	45	9	1	38	3	0	0
	Fire	158	1	228	18	196	28	38	105	23	5	13
Non-Fire	Non-Fire Crew, Camp		0	55	0	31	8	0	15	4	0	4
	Non-Fire			55	0	31	8	0	15	4	0	4
	Crew Summary	174	1	283	18	227	36	38	120	27	5	17

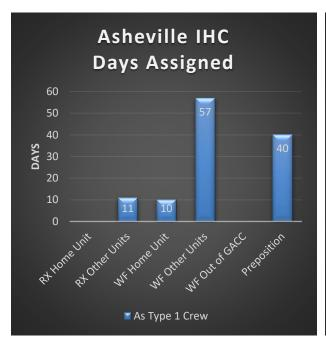


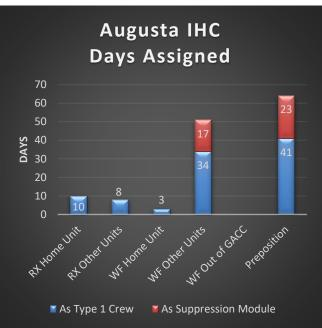
FL-BCP Parliament Fire 2017

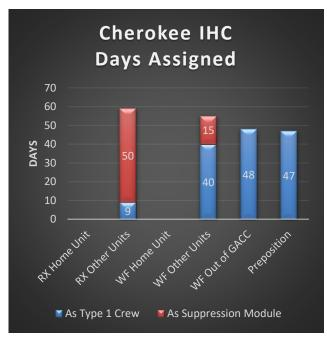
#### Southern Area Type 1 Crew/IHC Mobilization Summary

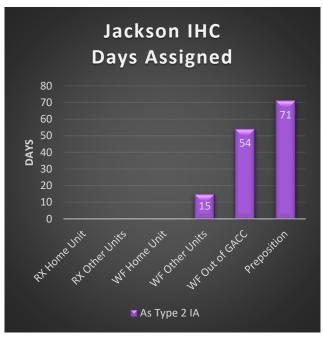
Source: COGNOS/ROSS Reports

Days Assigned to Incidents 2017: This total reflects all ROSS prescribed (RX) fire, wildfire, and all-hazards assignments; preposition and large fire support orders are included in the wildfire count.









Crew assignments outside of Southern Area included the areas of Idaho, Montana, and Utah. Season dates vary by crew: all Asheville assignments were between January and May, Cherokee assignments between January and September, and Augusta assignments between January and May.

Jackson IHC were mobilized only as a Type 2 IA to build crew cohesion. Their assignments dated June to September. All outside of Southern Area.

## Equipment Resource Order Summary Request Catalog Name: Equipment

Request Catal	og Name: Equipment											
Req Category Name	Req Catalog Item Name	Enter	Delete	Place	Retrieve	Fill	Unfill	Reassign	Release	Cancel	Cancel UTF	UTF
*Category Not Listed	! Equipment Not in Catalog (SEE DOC)	48	0	11	4	38	3	0	45	11	2	0
	*Category Not Listed	48	0	11	4	38	3	0	45	11	2	0
*Service, Category Not Listed	!Service, Equipment, Not in Catalog (SEE DOC)	9	1	0	0	8	0	0	9	0	0	0
	ervice, Category Not Listed	9	1	0	0	8	0	0	9	0	0	0
	Dozer, Type Any	11	0	1	1	9	0	0	10	2	0	0
ъ	Dozer, Type 3	30	0	47	2	22	0	1	22	2	5	15
Dozer	Dozer, Type 2	110	0	97	7	98	5	1	95	8	11	46
	Dozer, Type 1	8	0	7	1	8	0	0	8	0	0	0
	Dozer	159	0	152	11	137	5	2	135	12	16	61
Dozer, Strike Team	Dozer, Strike Team, Type 2	2	0	0	0	0	0	0	0	2	0	0
	Dozer, Strike Team	2	0	0	0	0	0	0	0	2	0	0
	Engine, Type Any	4	0	2	0	4	0	0	4	0	0	1
	Engine, Type 3, 4, 5, or 6	26	0	63	3	29	4	2	30	2	0	37
	Engine, Type 5	9	0	3	0	10	0	1	8	0	0	0
F	Engine, Type 4	9	0	13	1	9	2	1	8	3	0	21
Engine	Engine, Type 3	93	2	97	7	76	2	47	59	3	2	29
	Engine, Type 6	577	6	993	76	502	22	97	445	61	14	99
	Engine, Type 7	15	0	2	0	13	0	0	14	1	0	10
	Engine, Type 1	10	0	2	0	10	0	0	10	0	0	0
	Engine	743	8	1,175	87	653	30	148	578	70	16	197
Engine, Strike	Engine, Strike Team, Type 6	3	0	4	0	0	0	0	0	3	0	0
Team	Engine, Strike Team, Type 3,4,5 or 6	2	1	1	1	0	0	0	0	1	0	0
	Engine, Strike Team	5	1	5	1	0	0	0	0	4	0	0
Food Service, Mobile	Food Service, Mobile	1	0	2	1	0	0	0	0	1	0	0
	Food Service, Mobile	1	0	2	1	0	0	0	0	1	0	0
Gray Water	Gray Water Truck, Type 4	1	0	2	1	0	0	0	0	1	0	1
Truck	Gray Water Truck, Type 2	1	0	1	0	0	0	0	0	1	0	0
	Gray Water Truck	2	0	3	1	0	0	0	0	2	0	1
	Ambulance, Type 1	2	0	1	0	1	0	0	1	1	0	0
	Rescue Vehicle	2	0	0	0	2	0	0	2	0	0	0
Medical	Medical Squad Vehicle	1	0	0	0	1	0	0	1	0	0	0
	Ambulance, Type Any	4	0	1	0	4	0	0	4	0	0	1
	Medical Support Unit	1	0	0	0	1	0	0	0	0	0	0
	Medical	10	0	2	0	9	0	0	8	1	0	1
	Boat, Fire	3	0	5	0	3	0	0	2	0	0	0
	Masticator - Boom Mounted, Type 2	2	0	4	0	2	0	1	1	0	0	5
	Generator	27	0	9	0	21	0	4	19	3	0	0
Miscellaneous	Handwashing Station (Trailer Mounted)	1	0	3	1	0	0	0	0	1	0	0
	Tender, Fuel	1	0	1	1	1	0	0	1	0	0	0
	Feller Buncher, Type Any	0	0	0	0	0	0	0	0	0	0	2
	Lighting System, Trailer Mounted	9	0	0	0	7	0	0	7	2	0	0
	Lighting System, Other	5	0	0	0	5	0	0	5	0	0	0

							ı	Request Ca	talog Nar	ne: Equipi	ment Coi	ntinued
	Chipper, Type 2	11	0	0	0	5	0	2	3	6	0	0
	Road Grader, Type Any	2	0	2	0	3	1	0	3	0	0	0
	Road Grader, Type 2	10	0	9	0	5	1	0	6	4	1	3
	Excavator, Type 2	11	0	19	3	6	0	0	6	4	0	11
	Skidder, Type Any	4	0	0	0	1	0	0	1	4	0	0
	Front End Loader	1	0	1	0	1	0	0	1	0	0	0
	Chainsaw	6	0	0	0	6	0	0	6	0	0	0
	Fuel Tender, Type 2	1	0	2	0	0	0	0	0	0	1	1
	Skidder, Type 2	1	0	0	0	0	0	0	0	1	0	0
	Strip Mulchers/Masticators, Type Any	2	0	3	3	2	0	0	2	0	0	0
	Office, Modular	8	0	0	0	8	0	0	8	0	0	0
	Service Truck w/ Mechanic, Type 2	5	0	0	0	4	0	0	3	1	0	0
	Feller Buncher, Type 2	0	0	0	0	0	0	0	0	0	0	1
	Truck, Tow	2	0	2	0	2	0	0	2	0	0	0
	Excavator, Type Any	12	0	8	0	11	0	0	10	2	0	0
	Clerical Support Unit	1	0	0	0	0	0	0	0	1	0	0
	Strip Mulchers/Masticators, Type 2	1	0	1	0	1	0	0	1	0	0	1
	Excavator, Type 4	1	0	1	1	0	0	0	0	1	0	0
	Tent	2	0	0	0	2	0	0	0	0	0	0
	Road Grader, Type 1	8	0	12	1	8	0	0	6	0	0	2
	Excavator, Type 1	4	0	0	0	2	0	0	2	2	0	0
	Backhoe	14	0	1	0	10	2	1	8	5	0	0
	Forklift	17	0	1	0	16	0	0	16	1	0	1
	Fuel Tender, Type 1	4	0	0	0	1	0	0	1	3	0	0
	Fuel Tender, Type Any	3	0	7	1	3	0	0	4	0	0	0
	Retardant Plant, Portable	2	0	2	1	3	0	0	2	0	0	0
	Chipper, Type 3	1	0	3	0	1	0	0	1	0	0	1
	Chipper, Type Any	2	0	0	0	2	1	0	1	1	0	0
	Crash Rescue (Aircraft), Type 2	1	0	0	0	1	0	0	1	0	0	0
	Excavator, Type 3	2	0	0	0	2	0	0	3	0	0	0
	Fuel Tender, Type 3	1	0	0	0	1	0	0	1	0	0	0
	Masticator - Boom Mounted, Type Any	16	0	16	4	10	0	3	8	0	6	3
	Truck / Trailer, Refrigeration	8	0	4	3	4	0	0	4	5	0	0
	Truck, Dump	25	0	0	0	22	2	0	21	5	0	0
	Truck, Service	6	0	120	20	5 197	0	1	170	1 52	0	0
Miscellaneous	Miscellaneous	243	0	120	20	187	7	12	170	53	8	31
(FIRESCOPE ONLY)	Boat, Type 1	4	0	0	0	4	0	0	4	0	0	0
Miscellan	eous (FIRESCOPE ONLY)	4	0	0	0	4	0	0	4	0	0	0
Potable Water Truck	Potable Water Truck, Type 4 Potable Water Truck,	1	0	2	1	0	0	0	0	1	0	1
TIUCK	Type 2	1	0	2	0	0	0	0	0	1	0	0
	Potable Water Truck	2	0	4	1	0	0	0	0	2	0	1
Tender, Water (Support)	Tender, Water (Support), Type 3 Tender, Water (Support),	4	0	14	4	1	0	0	2	1	2	6
(Support)	Type Any	1	0	3	0	0	0	0	1	0	0	0

							F	Request Ca	talog Nan	ne: Equipr	nent Cor	ntinued
	Tender, Water (Support), Type 2	22	0	53	9	15	1	0	18	4	0	7
	Tender, Water (Support), Type 1	6	0	4	1	5	0	0	5	1	0	0
	Tender, Water (Support)	33	0	74	14	21	1	0	26	6	2	13
	Tender, Water (Tactical), Type Any	3	0	10	3	2	0	0	2	0	1	3
Tender, Water (Tactical)	Tender, Water (Tactical), Type 1	0	0	0	0	0	0	0	0	0	0	1
	Tender, Water (Tactical), Type 2	5	0	3	0	4	0	4	5	0	0	6
	Tender, Water (Tactical)	8	0	13	3	6	0	4	7	0	1	10
	Tractor Plow, Type 4	35	0	34	1	34	0	1	34	1	0	14
	Tractor Plow, Type Any	91	0	263	6	83	1	0	87	6	9	18
Tractor Plow	Tractor Plow, Type 2	45	0	67	6	27	0	6	21	11	8	19
	Tractor Plow, Type 3	20	0	27	0	18	0	1	17	0	2	7
	Tractor Plow, Type 5	16	0	12	0	17	1	0	18	0	0	0
	Tractor Plow	207	0	403	13	179	2	8	177	18	19	58
	Trailer - Operations	3	0	4	0	3	0	0	3	0	0	0
	Trailer - Logistics	7	0	9	0	4	1	0	7	1	0	0
	Trailer - Communications	2	0	3	0	2	0	0	2	0	0	0
	Trailer	41	1	7	0	37	0	2	33	3	0	0
Trailer	Trailer - Helicopter Operations Support	1	0	0	0	1	0	0	2	0	0	0
	Trailer - Command	12	0	8	0	10	0	3	8	0	0	0
	Trailer - Mobile Sleeper Unit	14	0	30	0	14	0	0	1	0	0	3
	Trailer - Mobile Office	6	1	0	0	5	0	1	5	0	0	0
	Trailer	86	2	61	0	76	1	6	61	4	0	3
	Transportation, Van, Box	21	0	2	0	19	0	2	18	3	0	0
	Transportation, Truck, Utility, Type 1	4	0	0	0	4	0	0	3	0	0	0
	Transportation, Boat	20	0	25	0	11	0	0	12	9	0	0
	Transportation, Lowboy, Type 1	15	0	0	0	13	0	1	13	2	0	0
	Transportation, Lowboy, Type 2	7	0	5	0	3	0	0	3	3	0	0
	Transportation, Vehicle, Utility Terrain (UTV)	65	0	28	10	50	0	7	45	16	1	1
	Transportation, Truck, Utility, Type 2	1	0	2	0	1	0	0	1	0	0	0
	Transportation, Van, Passenger	41	0	6	1	37	2	0	40	7	0	1
Transportation	Transportation, Bus, Crew Carrier	31	0	9	3	28	0	4	21	5	0	0
	Transportation, Tractor/Trailer	75	0	2	0	74	2	2	71	2	0	0
	Transportation, Vehicle, All Terrain (ATV)	48	0	12	2	43	0	13	35	4	1	2
	Transportation, Vehicle, Sport Utility (SUV)	248	0	4	1	207	8	0	198	30	2	1
	Transportation - Vehicle, Automobile	66	0	12	6	55	0	3	56	16	0	0
	Transportation, Lowboy	89	1	42	14	56	2	4	55	37	1	1
	Transportation, Bus, Coach	14	0	1	0	14	0	1	12	0	0	0
	Transportation, Truck, Flatbed	38	0	1	1	32	0	0	32	7	0	0
	Transportation, Tractor	75	0	7	1	75	1	2	74	1	0	0
	Transportation, Pickup	959	4	97	19	902	25	32	842	75	11	9
	Transportation	1,817	5	255	58	1,624	40	71	1,531	217	16	15
	<b>Equipment Summary</b>	3,379	17	2,280	214	2,942	89	251	2,751	403	80	391

## Overhead Resource Order Summary Request Catalog Name: Overhead

Req	Catalog Name: Overhed Req Catalog Item Name	<b>J</b> J										
Category Name	, ,	Enter	Delete	Place	Retrieve	Fill	Unfill	Reassign	Release	Cancel	Cancel UTF	UTF
*Category Not Listed	!NO QUALIFICATION	1	0	0	0	0	0	0	0	1	0	0
	*Category Not Listed	1	0	0	0	0	0	0	0	1	0	0
California Only	ASSISTANT MAFFS LIAISON OFFICER (CALIFIRE)	0	0	4	0	3	0	0	0	0	0	0
	CALIFORNIA ONLY	0	0	4	0	3	0	0	0	0	0	0
	Team, Natl Incident Mgmt Organization (NIMO) Short	2	0	8	1	5	0	0	3	0	0	0
	Team, Type 1 Short	4	0	4	0	0	0	0	3	0	1	0
	Module, Rapid Extraction Support (GACC ONLY)	4	0	0	0	4	0	0	4	0	0	0
	Module, Fuels	63	1	74	7	59	2	18	41	9	1	3
	Team, Buying	9	0	23	2	7	0	0	8	1	0	0
	Faller, Single	1	1	0	0	0	0	0	0	0	0	4
	Module, Wildland Fire, Type 1	3	0	12	1	2	0	1	3	0	0	38
	Module, Faller	81	0	128	7	46	2	5	48	22	6	22
Groups	Team, Administrative Payment	1	0	3	0	0	0	0	2	0	0	0
	Module, Suppression	144	2	153	12	105	8	52	83	19	3	6
	Team, Type 2 Long	9	0	20	2	7	0	1	8	0	0	1
	Module, Wildland Fire, Type 2	2	0	7	0	1	0	0	1	1	0	18
	Team, Natl Incident Mgmt Organization (NIMO) Long	2	0	4	0	3	0	0	1	0	1	0
	Team, All Risk NPS	1	0	4	2	0	0	0	0	1	0	0
	Team, Type 2 Short	13	0	7	3	4	0	1	9	4	1	0
	Team, Type 1 Long	7	1	6	0	5	0	1	4	2	0	0
	Team, Type 3	13	0	27	1	9	1	2	14	1	1	8
	Squad	2	0	2	0	3	1	0	2	0	0	0
	Groups	361	5	482	38	260	14	81	234	60	14	100
	HELICOPTER CREWMEMBER	515	1	578	29	493	12	194	315	46	4	102
	INCIDENT COMMANDER, TYPE 3	122	0	115	8	106	7	31	94	9	2	46
	LIAISON OFFICER	45	1	42	3	47	5	6	43	3	0	4
Positions	MEDICAL UNIT LEADER	42	0	72	2	44	4	8	36	6	0	24
	DOZER OPERATOR	116	1	40	2	113	1	11	110	4	0	4
	HELICOPTER MANAGER, SINGLE RESOURCE	522	7	543	26	424	8	208	335	40	7	91
	FINANCE/ADMINIST RATION SECTION CHIEF, TYPE 2	36	0	37	1	37	4	7	36	3	1	3

							Request	Catalog N	Name: Ov	erhead C	ontinued
PLANNING SECTION CHIEF, TYPE 2	39	0	43	1	40	1	5	45	4	0	9
ASSISTANT CACHE MANAGER	1	0	1	0	2	0	0	2	0	0	0
EQUIPMENT TIME RECORDER	26	0	73	2	26	0	7	26	0	1	39
PUBLIC INFORMATION OFFICER, TYPE 2	72	0	180	7	88	6	6	69	3	2	64
BASE CAMP MANAGER	55	0	105	0	59	3	7	57	4	3	72
PURCHASING AGENT - TEN THOUSAND	11	1	24	4	6	0	1	5	4	0	4
ATV OPERATOR	4	0	4	0	4	0	0	5	0	0	0
ADMINISTRATIVE PAYMENT TEAM LEADER	1	0	4	0	1	0	0	1	0	0	0
MAFFS LIAISON OFFICER	0	0	3	0	3	0	0	0	0	0	0
INTELLIGENCE SUPPORT	19	1	20	0	8	0	3	12	3	0	6
STRIKE TEAM LEADER, HEAVY EQUIPMENT	76	0	179	12	58	1	2	70	5	2	13
MAC GROUP COORDINATOR	1	0	0	0	1	0	0	1	0	0	0
RESOURCE ADVISOR, WILDFIRE	3	0	15	0	8	0	0	4	0	0	16
ADVANCED EMERGENCY MEDICAL TECHNICAN	0	0	0	0	0	0	0	0	0	0	1
ALL-HAZARDS INCIDENT COMMANDER TYPE 3	0	0	0	0	0	0	0	1	0	0	0
DRIVER/OPERATOR	74	1	55	12	66	3	3	63	11	2	10
AIRTANKER BASE MANAGER	28	0	57	2	37	3	4	26	1	1	13
RESOURCE ADVISOR	33	1	67	13	25	0	0	28	4	2	19
TIME UNIT LEADER	49	0	54	5	57	2	6	39	4	1	26
PUBLIC INFORMATION OFFICER, TYPE 1	25	0	48	2	24	3	3	20	3	0	23
WAREHOUSE MATERIALS HANDLER	26	0	1	1	27	7	0	21	6	0	1
BIOLOGICAL SCIENCE TECHNICIAN	3	0	7	0	5	0	0	7	0	0	1
ARCHEOLOGIST	35	0	86	9	21	2	0	18	4	12	41
SUPPORT DISPATCHER	172	3	215	14	182	10	27	125	16	3	81
ADMINISTRATIVE PAYMENT TEAM MEMBER	1	0	3	0	0	0	1	11	0	0	0
BURNED AREA RESPONSE SPECIALIST	2	0	3	0	5	0	0	2	0	0	2
PUBLIC INFORMATION OFFICER	80	0	166	2	100	4	6	75	6	1	45
BUYING TEAM MEMBER	44	0	56	3	41	2	1	56	2	0	14
SECURITY SPECIALIST - LEVEL 1	201	0	605	41	251	11	9	175	18	12	178

TASK FORCE	308	1	664	29	314	17	72	250	23	3	2
LEADER ORDERING	43	0	81	7	60	5	9	35	7	0	4
MANAGER DRIVER,											
COMMERCIAL DRIVER LICENSE	3	0	3	0	2	0	0	3	0	0	
FALLER, ADVANCED	92	0	31	1	80	2	37	45	0	0	
WILDLAND FIRE INVESTIGATOR	25	0	21	0	22	0	3	26	0	0	
TRACTOR PLOW OPERATOR	255	0	156	12	224	3	9	217	30	4	
INCIDENT COMMUNICATION S MANAGER	15	0	39	3	20	1	3	18	3	0	
EMERGENCY MEDICAL TECHNICIAN - PARAMEDIC	14	0	15	0	11	2	1	10	3	0	
RAMP MANAGER	28	0	86	4	40	1	2	26	2	0	
DECK COORDINATOR	5	0	10	0	1	0	0	4	0	0	
SINGLE ENGINE AIR TANKER MANAGER	36	0	71	2	38	1	3	35	1	1	
HELIBASE MANAGER, 1 TO 5 HELICOPTERS	37	0	50	3	30	0	9	27	7	0	
SPECIALTY TRACKED EQUIPMENT OPERATOR	12	0	26	3	12	1	1	7	1	1	
INCIDENT CONTRACT PROJECT INSPECTOR	5	0	8	2	8	0	1	5	0	0	
CACHE SUPPLY CLERK	2	0	0	0	2	1	0	2	1	0	
AIRCRAFT TIME KEEPER	0	0	3	0	3	0	0	0	0	0	
INCIDENT WEBMASTER	0	0	0	0	0	0	0	0	0	0	
PRESCRIBED FIRE MANAGER, TYPE 2	1	0	2	0	0	0	0	1	0	0	
TECHNICAL RESCUE TEAM LEADER (ALL HAZARD)	1	0	0	0	2	0	0	1	0	0	
INITIAL ATTACK DISPATCHER	216	2	306	17	186	12	30	157	21	4	1
FIRING BOSS	268	0	140	5	183	1	149	133	8	0	
SAFETY OFFICER, TYPE 2	104	1	217	7	120	12	6	99	10	2	
HEAVY EQUIPMENT BOSS, SINGLE RESOURCE	129	0	553	13	230	17	5	124	7	0	2
PURCHASING AGENT - TWENTY-FIVE THOUSAND	11	0	20	2	10	0	1	8	0	2	
TRAINING SPECIALIST	17	0	41	2	21	0	1	18	1	1	
EMERGENCY MEDICAL TECHNICIAN, FIRELINE	33	0	75	1	36	3	1	23	5	1	
FIELD OBSERVER	28	0	117	6	32	1	0	27	3	0	
DOZER OPERATOR, INITIAL ATTACK	65	0	66	1	54	5	9	52	4	2	

							Request (	Catalog N	lame: Ov	erhead C	ontinued
FIXED OR ROTOR WING PILOT	114	0	28	1	106	0	33	80	2	0	0
AGENCY ADMINISTRATOR	12	0	7	0	16	0	1	12	1	0	0
FIRE BEHAVIOR ANALYST	35	2	56	3	33	3	2	25	4	0	32
AGENCY REPRESENTATIVE	15	0	28	0	14	0	1	16	1	0	0
FALLER, BASIC	177	0	22	0	158	3	50	93	10	0	0
LOGISTICS SECTION CHIEF, TYPE 1	23	0	27	3	19	0	1	20	1	0	1
LOGISTICS SECTION CHIEF TYPE 3	19	0	8	0	16	1	4	22	0	0	3
FALLER, INTERMEDIATE	217	0	63	2	206	7	37	122	9	0	5
FIRE EFFECTS MONITOR	34	0	8	0	29	0	24	13	0	0	2
COMMUNICATION S UNIT LEADER	41	0	59	6	46	1	11	41	1	0	12
RECEIVING/DISTR IBUTION MANAGER	39	0	132	7	47	5	5	37	1	0	63
PUBLIC INFORMATION OFFICER, TYPE 3 (ALL HAZARD)	2	0	6	0	6	1	0	2	0	0	1
STATUS CHECK- IN RECORDER	40	0	76	1	44	4	7	46	2	3	43
BUYING TEAM LEADER	8	0	10	0	7	0	0	13	0	0	2
FOOD UNIT LEADER	15	0	52	4	33	4	2	13	1	2	22
INCIDENT COMMANDER, TYPE 1	21	1	15	0	18	0	3	17	0	0	0
AERIAL OBSERVER	1	0	0	0	1	0	0	1	0	0	0
HELICOPTER RAPPEL SPOTTER	5	0	4	0	0	0	0	5	1	0	0
FORK LIFT OPERATOR	2	0	5	0	1	0	0	2	0	0	3
HUMAN RESOURCE SPECIALIST	2	0	14	1	5	1	0	1	0	1	25
RAWS TECHNICIAN	1	0	0	0	1	0	0	1	0	0	0
EMERGENCY MEDICAL TECHNICIAN - INTERMEDIATE	0	0	0	0	0	0	0	0	0	0	2
INTERAGENCY RESOURCE REPRESENTATIVE	8	0	11	1	11	1	0	11	0	0	0
ADVANCED EMERGENCY MEDICAL TECHNICIAN, FIRELINE	0	0	1	0	0	0	0	0	0	0	5
BOAT OPERATOR LESS THAN 25' LENGTH	23	0	49	0	23	1	0	22	0	0	0
PRESCRIBED FIRE CREW MEMBER	24	0	36	0	5	1	0	23	2	0	0
SITUATION UNIT LEADER	53	0	83	7	56	7	6	49	7	0	45
SAFETY OFFICER, TYPE 1	33	0	44	1	42	5	2	23	4	1	8
PREVENTION EDUCATION TEAM LEADER	6	0	14	0	11	1	0	5	1	0	0
AIR OPERATIONS BRANCH DIRECTOR	41	0	45	0	45	6	4	37	4	0	4

							Request (	Catalog N	Name: Ov	erhead C	ontinued
GROUND		_		_		_					
SUPPORT UNIT LEADER	52	0	76	5	67	7	6	55	4	0	28
SMOKEJUMPER	16	0	0	0	0	0	0	0	16	0	0
OPERATIONS SECTION CHIEF, TYPE 2	67	1	77	6	78	1	13	72	3	0	14
FACILITIES UNIT LEADER	45	0	61	0	47	4	3	48	2	2	17
FINANCE/ADMINI STRATION SECTION CHIEF TYPE 3	13	0	14	1	10	0	3	15	1	0	7
RADIO OPERATOR	52	1	184	7	61	5	6	48	3	1	147
ELECTRICIAN	8	0	19	0	4	0	0	3	1	2	5
EQUIPMENT INSPECTOR	2	0	12	0	5	2	0	2	0	0	52
CRITICAL INCIDENT STRESS DEBRIEFER	2	0	2	0	0	0	0	0	0	0	0
CONTRACTING OFFICER	6	0	9	1	6	0	1	4	1	0	7
SUPPORT BRANCH DIRECTOR	1	0	3	0	0	0	0	1	0	0	0
AVIATION INSPECTOR	1	0	2	0	1	0	0	1	0	0	0
AIR QUALITY SPECIALIST	0	0	0	0	0	0	0	0	0	0	3
BAER - CULTURAL RESOURCE SPECIALIST	1	0	6	0	2	0	0	1	0	0	1
HELICOPTER COORDINATOR	0	0	0	0	0	0	0	0	0	0	29
WATER HANDLING SPECIALIST	0	0	0	0	0	0	0	0	0	0	2
INFRARED COORDINATOR, NATIONAL	0	0	1	0	1	0	0	0	0	0	0
CLIMBER	1	0	3	0	0	0	0	1	0	0	0
BAER -	0	0	0	0	0	0	0	0	0	0	1
HYDROLOGIST AIRCRAFT DISPATCHER	54	0	76	3	39	1	6	43	8	1	58
COMPENSATION/ CLAIMS UNIT	24	0	34	3	24	6	2	15	5	2	28
LEADER PLASTIC SPHERE DISPENSER OPERATOR	28	1	32	2	19	3	5	17	2	1	3
OPERATIONS BRANCH DIRECTOR	24	0	38	0	24	5	3	16	4	0	16
OPERATIONS SECTION CHIEF, TYPE 1	48	1	56	1	46	6	4	36	3	3	8
LOGISTICS SECTION CHIEF, TYPE 2	47	0	70	6	39	4	5	48	2	2	3
PERSONNEL TIME RECORDER	54	0	85	3	62	3	7	60	3	0	23
WAREHOUSE MATERIALS HANDLER LEADER	2	0	0	0	3	1	0	3	0	0	1
RESOURCE UNIT LEADER	94	2	104	3	90	4	12	89	5	4	40
AIR SUPPORT GROUP SUPERVISOR	29	0	41	2	36	1	5	21	1	0	33
COMPUTER TECHNICAL SPECIALIST	9	0	2	0	9	0	1	8	0	0	2

							Request	Catalog I	Name: Ov	erhead C	ontinued
RETARDANT CREWMEMBER	18	0	17	1	14	0	2	18	1	1	5
STRATEGIC OPERATIONAL PLANNER	8	0	10	0	0	0	0	8	0	0	21
HELIBASE MANAGER, 6 OR MORE HELICOPTERS	15	0	45	2	16	0	4	10	1	0	49
PREVENTION EDUCATION TEAM MEMBER	8	0	18	0	11	0	0	10	0	0	2
PROCUREMENT UNIT LEADER	19	0	38	1	13	1	3	10	0	5	20
MAFFS TANKER BASE SPECIALIST	0	0	17	0	7	0	0	0	0	0	8
CREW REPRESENTATIVE	1	0	4	0	3	0	1	1	0	0	19
SECURITY SPECIALIST - LEVEL 2	54	0	240	7	96	4	1	46	5	2	154
INTELLIGENCE LEAD	1	0	1	0	0	0	0	1	0	0	0
FORWARD LOOKING INFRARED OPERATOR	1	0	2	1	0	0	0	0	0	1	1
PLANNING SECTION CHIEF, TYPE 3	25	1	20	1	20	1	4	25	2	0	7
FELLING BOSS (SINGLE RESOURCE)	5	0	28	0	9	0	0	4	0	0	126
DISPLAY PROCESSOR	0	0	4	1	3	0	0	0	0	0	15
MILITARY LIAISON OFFICER	0	0	0	0	0	0	0	0	0	0	1
COOK	2	0	2	0	2	0	0	2	0	0	0
HELITORCH MANAGER	0	0	0	0	0	0	0	0	0	0	5
FEMA ESF #4 WILDLAND SUPPORT	20	0	19	0	10	0	8	12	1	0	0
ASSISTANT AREA COMMAND, LOGISTICS CHIEF	0	0	1	0	1	0	0	0	0	0	2
OPERATIONS SECTION CHIEF, TYPE 3 (WILDLAND FIRE)	0	0	0	0	0	0	0	0	0	0	3
SAFETY OFFICER OCCUPATIONAL HEALTH (ALL HAZARD)	1	0	0	0	0	0	0	0	1	0	0
EQUIPMENT MANAGER	51	1	200	9	108	6	7	47	0	0	69
ENGINE BOSS	1,088	6	821	52	941	31	248	913	64	9	106
AIR TACTICAL GROUP SUPERVISOR	240	1	171	13	202	4	77	167	10	0	62
STRIKE TEAM LEADER, ENGINE	42	0	122	4	26	1	8	37	3	1	70
PRESCRIBED FIRE BURN BOSS, TYPE 2	191	0	157	8	101	0	85	84	13	0	2
WILDLIFE BRANCH DIRECTOR (ALL HAZARD)	1	0	2	0	1	0	0	1	0	0	1
BIOLOGIST	13	0	20	2	12	0	0	16	1	0	1
EXPANDED DISPATCH RECORDER	62	1	46	0	62	2	9	50	1	2	5

							Request (	Catalog N	lame: Ov	erhead C	ontinued
SAFETY OFFICER, LINE	82	0	206	14	102	7	9	61	14	0	144
TRACTOR PLOW OPERATOR, INITIAL ATTACK	66	0	36	3	62	2	3	61	3	1	7
OPERATIONS SECTION CHIEF, TYPE 3 (ALL HAZARD)	6	0	0	0	5	0	2	8	1	0	1
PRESCRIBED FIRE BURN BOSS, TYPE 3	39	1	20	3	26	0	24	14	0	0	0
INCIDENT COMMANDER, TYPE 2	36	0	24	0	37	2	6	38	4	1	3
PLANNING SECTION CHIEF, TYPE 1	21	0	24	0	13	2	1	19	2	0	0
SECURITY MANAGER	17	0	37	3	22	2	3	14	3	0	46
HELICOPTER RAPPELER	17	0	26	0	0	0	0	25	0	0	11
CAMP HELP	214	0	0	0	222	2	1	134	1	0	0
HEAVY EQUIPMENT OPERATOR (ALL HAZARD)	7	1	11	0	4	1	0	3	0	2	4
GEOSPATIAL ANALYST	4	0	6	0	1	0	0	4	0	0	0
DRIVER CLASS A (ALL HAZARD)	1	0	3	0	1	0	0	1	0	0	0
AGENCY AVIATION MILITARY LIAISON	0	0	0	0	0	0	0	0	0	0	1
AIRSPACE COORDINATOR	0	0	10	1	5	1	0	1	0	0	6
AREA COMMAND AVIATION COORDINATOR	0	0	0	0	1	0	0	0	0	0	0
INCIDENT MEDICAL SPECIALIST TECHNICIAN	0	0	0	0	0	0	0	0	0	0	1
FEMA ESF #4 ADMINISTRATIVE SUPPORT	19	0	21	1	7	1	5	13	1	1	0
TAKEOFF AND LANDING COORDINATOR	0	0	0	0	0	0	0	0	0	0	4
ECOLOGIST (ALL HAZARD)	1	0	3	0	1	0	0	1	0	0	0
FIRE FIGHTER TYPE 2	2,937	4	649	33	2,868	94	635	2,145	83	6	52
INCIDENT COMMUNICATION S TECHNICIAN	48	1	103	8	51	2	4	44	5	0	37
TECHNICAL SPECIALIST	1,230	5	815	54	1,135	60	84	1,088	84	11	34
GIS SPECIALIST	85	0	156	6	110	11	14	81	6	2	51
MIXMASTER	29	0	47	1	21	0	4	27	0	0	3
EXPANDED DISPATCH COORDINATOR	23	0	51	7	27	1	4	17	2	1	7
DEMOBILIZATION UNIT LEADER	19	0	48	3	21	4	2	14	3	1	28
INCIDENT COMMANDER, TYPE 5	288	1	65	3	271	12	62	141	12	2	1
INCIDENT TECHNOLOGY SUPPORT SPECIALIST	37	0	30	1	39	3	7	34	2	1	4

							Request	Catalog N	Name: Ove	erhead C	ontinued
COST UNIT LEADER	48	0	61	1	54	4	7	40	3	1	19
FEMA ESF #4 PRIMARY LEADER	85	2	71	7	50	4	20	46	12	5	2
STRIKE TEAM LEADER, CREW	6	0	1	0	6	0	0	11	0	0	13
INCIDENT BUSINESS ADVISOR	20	0	41	0	18	1	2	19	0	1	6
LONG TERM FIRE ANALYST	10	0	27	2	4	1	0	5	0	3	29
INCIDENT METEOROLOGIST	11	0	60	6	37	3	0	13	0	0	0
PRESCRIBED FIRE BURN BOSS, TYPE 1	1	0	0	0	1	0	0	1	0	0	1
FUELING SPECIALIST	4	0	0	0	4	0	0	4	0	0	0
PARAMEDIC, FIRELINE	39	0	142	21	34	5	1	31	10	6	68
PURCHASING AGENT - FIFTY THOUSAND	4	0	3	0	4	0	0	4	0	0	0
DOCUMENTATIO N UNIT LEADER	13	0	33	3	13	0	3	10	1	3	34
GENERAL MECHANIC	8	0	6	0	6	0	3	3	2	0	5
FIXED WING PARKING TENDER	26	0	69	2	35	1	9	19	0	1	25
CACHE DEMOBILIZATON SPECIALIST	3	0	4	0	1	0	1	2	0	0	0
PARA ARCHAEOLOGIST	4	0	12	0	1	0	0	0	0	4	10
SAFETY OFFICER, TYPE 3 (ALL HAZARD)	6	0	1	0	5	0	3	5	0	0	3
COMPUTER DATA ENTRY RECORDER	0	0	0	0	0	0	0	0	0	0	1
COMPENSATION FOR INJURY SPECIALIST	1	0	3	0	1	0	0	1	0	0	3
SECURITY GUARD (NOT LAW ENFORCEMENT)	0	0	1	1	0	0	0	0	0	0	3
MAFFS AIRTANKER BASE MANAGER	0	0	1	0	1	0	0	1	0	0	0
FIREFIGHTER, TYPE 1	1,957	6	532	22	1,691	20	762	1,390	101	11	21
DIVISION/GROUP SUPERVISOR	250	1	494	26	278	16	37	238	8	3	152
ENGINE OPERATOR	261	2	128	3	209	8	55	223	19	2	24
FINANCE/ADMINI STRATION SECTION CHIEF, TYPE 1	27	1	24	0	23	1	2	19	0	0	5
CREW BOSS	357	0	87	4	348	4	128	244	4	0	66
SUPERVISORY DISPATCHER	27	0	30	0	29	3	6	20	1	0	21
INCIDENT COMMANDER, TYPE 4	229	0	139	16	189	3	93	146	21	0	12
STRUCTURAL PROTECTION SPECIALIST	13	0	28	0	12	2	1	7	2	1	14
SERVICE BRANCH DIRECTOR	6	0	3	0	6	1	0	4	1	0	0
SUPPLY UNIT LEADER	30	0	45	2	32	1	5	34	1	1	23
EMERGENCY MEDICAL TECHNICIAN - BASIC	9	0	0	0	9	0	0	9	0	0	1

							Request	Catalog N	Name: Ov	erhead C	ontinued
AIRCRAFT BASE RADIO OPERATOR	27	0	55	0	15	0	6	23	1	0	45
UTILITY TERRAIN VEHICLE OPERATOR	2	0	0	0	2	0	0	2	0	0	0
CAMP CREW BOSS	43	0	0	0	46	0	0	27	0	0	0
INFRARED INTERPRETER	5	0	12	0	15	2	0	7	0	0	0
ENGINEER	1	0	4	1	1	0	0	1	0	0	1
PREVENTION TECHNICIAN	9	0	22	2	2	0	2	3	2	2	83
STAGING AREA MANAGER	9	0	22	0	7	1	0	3	4	2	45
FIRE CACHE MANAGER	0	0	1	0	1	0	0	1	0	0	0
PARKING TENDER	1	0	4	0	0	0	0	1	0	0	12
MODULAR AIRBORNE FIRE FIGHTING SYSTEM ASSISTANT LIAISON OFFICER	0	0	3	0	2	0	0	1	0	0	0
Positions	16,567	65	14,777	763	15,724	627	3,656	12,713	984	198	4,835
Overhead Summary	16,929	70	15,263	801	15,987	641	3,737	12,947	1,045	212	4,935



FL-BCP Cowbell 2017

#### National Incident Management Organization-NIMO

NIMO teams dispatched out of Southern Area were assigned to incidents both within the Southern Area and out west in the Great Basin, Northwest & South Ops. Quesinberry's NIMO Team was assigned 14 days to Hurricane Maria Support.

Inc. GACC	Inc. Number	Incident Name	Mob ETD	Demob ETA	Days Assigned	Inc. Type
Resource Na						
CA-ONCC	CA-R05-000008	2017 R05 Support	7/13/17	8/3/17	22	Preparedness/Preposition
UT-GBC	ID-PAF-000159	Highline	8/15/17	9/23/17	40	Wildfire
CA-OSCC	CA-BDF-012156	FY 2017 BDF Support	8/4/17	8/11/17	8	Preparedness/Preposition
CA-OSCC	CA-BDF-011800	BDF Memorial Support	8/5/17	8/11/17	7	Wildfire
Resource Na	me: TEAM - IMT - NI	MO - SA - Quesinb	erry			
GA-SAC	GA-OKR-017006	West Mims	5/21/17	6/11/17	22	Wildfire
OR-NWC	OR-MHF-000176	Indian Creek	7/26/17	8/19/17	25	Wildfire
UT-GBC	ID-BOF-000776	Bearskin	8/27/17	9/12/17	17	Wildfire
GA-SAC	NY-FE2-000009	FEMA R2 Puerto Rico Hurricane Maria - HHS Support	10/2/17	10/15/17	14	Hurricane/Typhoon

#### **Type 1 Incident Management Teams**

The Southern Area Type 1 Red Team had 1 Out of Area incident assignment in Montana. Both Southern Area Type 1 Teams were mobilized to incidents in Oklahoma and Florida. There were 4 Type 1 Incident Management teams that were assigned 79 days from outside Southern Area to assist with hurricane response efforts.

	In Area Incident Management Teams										
Inc. GACC	Inc. Number	Incident Name	Mob ETD	Demob ETA	Days Assigned	Inc. Type					
Resource Na	me: TEAM - IMT - T1	- Long - SA - Dueitt									
GA-SAC	OK-OKS-000529	NW Oklahoma Complex	3/7/2017	3/22/2017	17	Complex					
GA-SAC	GA-OKR-017006	West Mims	5/2/2017	5/23/2017	22	Wildfire					
MT-NRC	MT-R01-000013	2017 Northern Rockies IMT Staging	9/2/2017	9/5/2017	4	Preparedness/Preposition					
MT-NRC	MT-BDF-002217	Meyers	9/5/2017	9/23/2017	19	Wildfire					
Resource Na	me: TEAM - IMT - T1										
GA-SAC	FL-BCP-017033	Cowbell	4/15/2017	4/27/2017	13	Wildfire					

		ams				
Inc. GACC	Inc. Number	Incident Name	Mob ETD	Demob ETA	Days Assigned	Inc. Type
Resource Na	me: TEAM - IMT - T1	- Long - CA - Mcg	gowan			
GA-SAC	NY-FE2-000004	FEMA R2 Puerto Rico Hurricane Maria	9/23/2017	10/15/2017	23	Hurricane/Typhoon
Resource Na	me: TEAM - IMT - T1	- Short - RM - Pech	nota			
GA-SAC	NY-FE2-000012	FEMA R2 Puerto Rico Hurricane Maria - IMTS	10/25/2017	11/10/2017	17	Hurricane/Typhoon
Resource Na	me: TEAM - IMT - T1	- SHORT - NW - Ted	am3			
GA-SAC	NY-FE2-000012	FEMA R2 Puerto Rico Hurricane Maria - IMTS	10/27/2017	11/13/2017	18	Hurricane/Typhoon
Resource Na	me: TEAM - IMT - T1	- GB - TEAM 2 - MG	artin			
GA-SAC	NY-FE2-000012	FEMA R2 Puerto Rico Hurricane Maria - IMTS	10/27/2017	11/16/2017	21	Hurricane/Typhoon

#### **Type 2 Incident Management Teams**

Type 2 Incident Management Teams from the Southern Area were assigned for 88 days for preposition and wildfire support combined. The Southern Area mobilized 2 Type 2 IMT's for hurricane response for Texas, Puerto Rico, and the Virgin Islands for a combined 46 days. All out of Area Type 2 Incident Management Teams were assigned for a total of 101 days to assist with hurricane response efforts.

	In Area Incident Management Teams										
Inc. GACC	Inc. Number	Incident Name	Mob ETD	Demob ETA	Days Assigned	Inc. Type					
Resource Nam	ne: TEAM - IMT - T2 -										
OR-NWC	WA-OWF-000333	2017 PNW GACC IMT Preposition	8/26/2017	8/30/2017	4	Preparedness/Preposition					
OR-NWC	WA-OWF-000365	Norse Peak	8/30/2017	9/8/2017	10	Wildfire					
Resource Nam	ne: TEAM - IMT - T2 -	Long - SA - Parrish									
GA-SAC	FL-BCP-017033	COWBELL	4/2/2017	4/19/2017	18	Wildfire					
GA-SAC	TX-FEMA-170002	Harvey - Team 2	8/28/2017	9/16/2017	20	Hurricane/Typhoon					
Resource Nan	ne: TEAM - IMT - T2 -	Short - SA - Parrish									
GA-SAC	NY-FE2-000003	FEMA R2 USVI Hurricane Maria - St. Thomas	9/23/2017	10/2/2017	10	Hurricane/Typhoon					
GA-SAC	NY-FE2-000009	FEMA R2 Puerto Rico Hurricane Maria - HHS Support	10/2/2017	10/7/2017	6	Hurricane/Typhoon					
Resource Nam	ne: TEAM - IMT - T2 -										
GA-SAC	PR-EYF-000001	El Yunque Hurricane IRMA Support	9/13/2017	9/22/2017	10	Hurricane/Typhoon					
Resource Nan	ne: TEAM - IMT - T2 -	Long - Southern A	rea State IMT		1						
GA-SAC	GA-OKR-017006	West Mims	5/21/2017	6/11/2017	22	Wildfire					
Resource Nan	ne: TEAM - IMT - T2 -	Long - Kline GFC									
GA-SAC	GA-OKR-017006	West Mims	4/12/2017	5/5/2017	24	Wildfire					
Resource Nam	ne: TEAM - IMT - T3 -	Short -Ingram GFC	C (Filled as Typ	e 2 Team)							
GA-GASC	GA-GAS-000001	Winter Storms - JAN 2017	1/22/2017	1/30/2017	9	Thunderstorm/Tornado/Wind					
Resource Nan	ne: TEAM - IMT - T2 -	Short - FFS Red Ted	am		1						
GA-SAC	FL-FLS-170088	Lee Williams Rd	3/7/2017	3/16/2017	10	Wildfire					

Inc. GACC	Inc. Number	Incident Name	Mob ETD	Demob ETA	Days Assigned	Inc. Type
Resource Na	me: TEAM - IMT - T2	- Long - FDNY				
GA-SAC	TX-FEMA-170001	Harvey - Team 1	9/2/2017	9/10/2017	9	Hurricane/Typhoon
GA-SAC	GA-FE4-017003	FEMA R4 Florida Hurricane Irma Support	9/12/2017	9/15/2017	4	Hurricane/Typhoon

FL-FIC	Ga-Fe4-170006	Florida FEMA Hurricane Irma Support - So. Florida	9/15/2017	9/22/2017	8	Hurricane/Typhoon
GA-SAC	NY-FE2-000005	FEMA R2 Puerto Rico Hurricane Maria - FDNY	9/25/2017	10/12/2017	18	Hurricane/Typhoon
Resource Na	me: TEAM - IMT - T2	- No - Coots				
GA-SAC	NY-FE2-000010	FEMA R2 Puerto Rico Hurricane Maria - Saw Ops	10/7/2017	10/10/2017	4	Hurricane/Typhoon
Resource Na	me: TEAM - IMT - T2	- Short - Ca - Washi	ngton			
GA-SAC	NY-FE2-000006	FEMA R2 Puerto Rico Hurricane Maria - IMT/Sawyers	9/23/2017	10/12/2017	20	Hurricane/Typhoon
Resource Na	me: TEAM - IMT - T2	- GB - Team 5 - Bird				
GA-SAC	NY-FE2-000002	FEMA R2 USVI Hurricane Maria - St. Croix	9/24/2017	10/15/2017	22	Hurricane/Typhoon
Resource Na	me: TEAM - IMT - T2	- Short - Eastern Are	ea			
GA-SAC	NY-FE2-000012	FEMA R2 Puerto Rico Hurricane Maria - IMTS	10/27/2017	11/11/2017	16	Hurricane/Typhoon



FL-BCP Cowbell 2017

#### **Type 3 Incident Management Teams**

Arkansas/Oklahoma mobilized a Type 3 Incident Management team to incidents in Rocky Mountain and Pacific Northwest areas for preposition and support. In area and out of area Type 3 Incident Management Teams were assigned for a total of 100 days for hurricane support.

Inc. GACC	Inc. Number	Incident Name	Mob ETD	Demob ETA	Days Assigned	Inc. Type
Resource No						
CO-RMC	CO-RMC-170008	2017 RMA PREPOSITION OF OH/CR/EQ/SU	7/8/2017	8/1/2017	25	Preparedness/Preposition
OR-NWC	WA-OWF-000333	2017 PNW GACC IMT PREPOSITION	8/8/2017	8/12/2017	4	Preparedness/Preposition
OR-NWC	OR-RSF-000002	OR-RSF ABCD MISC FY17	8/12/2017	8/28/2017	17	Incident/Event Support
Resource No	ıme: TEAM - IMT - T3	- NC - HARDEE				
GA-SAC	TX-FEMA-170007	HARVEY - TEAM - 6	9/1/2017	9/9/2017	9	Hurricane/Typhoon
Resource No	ıme: TEAM - IMT - T3	- NCF				
GA-SAC	NC-NCS-170004	SUGAR COVE	1/30/2017	2/4/2017	6	Wildfire
Resource No	ıme: TEAM - IMT - T3					
GA-SAC	TX-FEMA-170004	HARVEY - TEAM 4	8/28/2017	9/14/2017	18	Hurricane/Typhoon

	Out of Area Incident Management Teams										
Inc. GACC	Inc. Number	Incident Name	Mob ETD	Demob ETA	Days Assigned	Inc. Type					
Resource No	Resource Name: TEAM - IMT - T3 - RM - CO-DFPC - Team GRAY										
GA-SAC	GA-FE4-170001	GEORGIA HURRICANE IRMA FEMA SUPPORT	9/9/2017	9/22/2017	14	Hurricane/Typhoon					
Resource No	ıme: Team, Type 3 -	All Hazard - Tean	n 1								
GA-SAC	TX-FEMA-170008	HARVEY - TEAM - 7	9/2/2017	9/17/2017	16	Hurricane/Typhoon					
Resource No	ıme: TEAM - IMT - T3	3 - PA State									
GA-SAC	GA-FE4-170004	FLORIDA FEMA HURRICANE IRMA SUPPORT - PA IMT	9/11/2017	9/15/2017	5	Hurricane/Typhoon					
GA-SAC	GA-FE4-170006	FLORIDA FEMA HURRICANE IRMA SUPPORT - SO. FLORIDA	9/15/2017	9/22/2017	8	Hurricane/Typhoon					
GA-SAC	NY-FE2-000011	FEMA R2 HURRICANE MARIA - AIRLIFT SC	10/15/2017	11/4/2017	21	Hurricane/Typhoon					
Resource No	ıme: TEAM - IMT - T3										
GA-SAC	TX-FEMA-170006	HARVEY - TEAM - 5	9/1/2017	9/9/2017	9	Hurricane/Typhoon					

#### **Buying Teams**

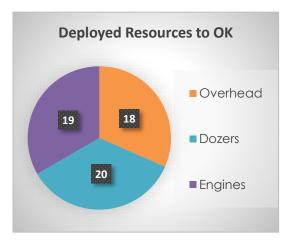
Buying Teams from the Southern Area were mobilized 7 times for a total of 128 days on assignment to support incidents within the Southern Area, South Ops, and Northern Rockies geographic areas.

Inc. GACC	Inc. Number	Incident Name	Mob ETD	Demob ETA	Days Assigned	Inc. Type				
Resource No	Resource Name: TEAM - BUYING - SA - 2 - TAYLOR									
GA-SAC	FL-BCP-017033	COWBELL	4/1/2017	4/16/2017	16	Wildfire				
GA-SAC	GA-OKR-017006	WEST MIMS	5/26/2017	6/14/2017	20	Wildfire				
MT-NRC	MT-LNF-000250	FY17 LOLO NF FIRE SUPPORT	8/1/2017	8/18/2017	18	Wildfire				
OR-NWC	OR-RSF-000326	CHETCO BAR	9/14/2017	10/6/2017	23	Wildfire				
Resource No	me: TEAM - BUYING	G - SA - 3 - CHEEK	S							
GA-SAC	GA-OKR-017006	WEST MIMS	5/14/2017	6/11/2017	29	Wildfire				
GA-SAC	TX-FEMA-170010	HARVEY BUYING TEAM	9/3/2017	9/8/2017	6	Hurricane/Typhoon				
CA-ONCC	CA-KNF-000034	2017 KNF SUPPORT	9/17/2017	10/2/2017	16	Incident/Event Support				

Out of Area Buying Teams						
Inc. GACC	Inc. Number	Incident Name	Mob ETD	Demob ETA	Days Assigned	Inc. Type
Resource Name: TEAM - BUYING - T1 - TEAM 2 - GAGNON						
GA-SAC	GA-OKR-017006	WEST MIMS	5/2/2017	5/17/2017	16	Fire - Wildfire
Resource Name: TEAM - BUYING - NR						
GA-SAC	FL-BCP-017033	COWBELL	4/16/2017	5/5/2017	20	Fire - Wildfire
TEAM - BUYING - TEAM 2 - DUTCHER						
GA-SAC	GA-OKR-017006	WEST MIMS	4/11/2017	4/22/2017	12	Fire - Wildfire
TEAM - BUYING - NATIONAL TEAM 1 - GB - WHARTON						
GA-SAC	GA-OKR-017006	WEST MIMS	4/20/2017	5/5/2017	16	Fire - Wildfire

#### **2017 Compact Dispatches**

#### **South Central Compact**




On March 7, 2017, the South Central Forest Fire Compact State Forester was activated at the request of Oklahoma State Forester George Geissler. Cooperation among the states was outstanding and ten different states responded to the need. A total of 101 personnel were deployed.

Conditions in Oklahoma improved in April and the Compacted was closed on April 18, 2017.

#### **Southeastern Compact**

As the fire situation was ongoing in Oklahoma, the Southeastern Forest Fire Compact was activated at the request of State Forester Jim Karels of Florida on March 23, 2017 due to their fire situation. The Compact was closed on June 17<sup>th</sup>.

A total of 33 personnel were deployed.



**END OF REPORT**